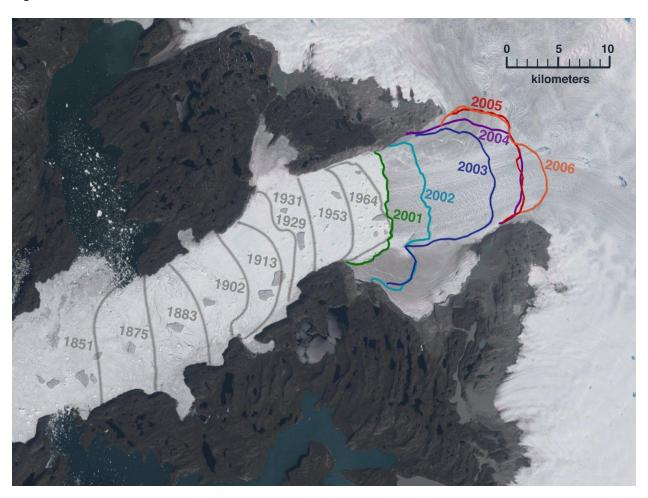
RS Test Images

Figure 1:



The Jakobshavn Glacier is in western Greenland and drains the central ice sheet. The glacier flows from upper right to lower left.

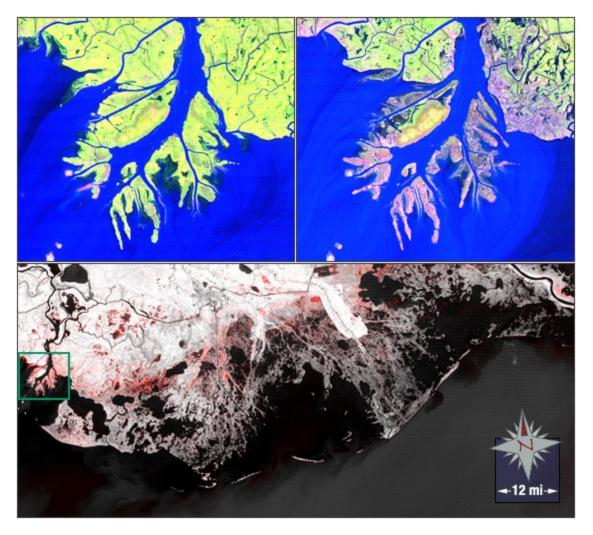
Image courtesy of: NASA. By Cindy Starr, based on data from Ole Bennike and Anker Weidick of the Geological Survey of Denmark and Greenland and Landsat data

Figure 2:



Image courtesy of: Google Maps


Figure 3:



Hurricane Gustav made landfall in coastal Louisiana on Sept. 1, 2008. The two above images are before and after NDVI images of the green box in the lower image.

Image Courtesy of: NASA, Landsat program

Figure 4:



The image is of the Hudson River and the greater New York City area shortly after Hurricane Irene passed through in Sept. 2011.

Photo courtesy of: Jeff Schmaltz, NASA GSFC